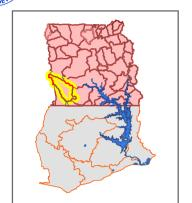

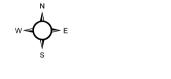


USAID IMPLEMENTING PARTNERS OPERATIONAL COMMUNITIES BOLE DISTRICT, NORTHERN REGION, 2014





Layer	Data source	Year
	Ghana Statistical	
Adinistrative Boundary	Serice	2011
	USAID Implementing	2014
USAID Implementing Patners	Patners Operational	
Operational Comunities	Comunities	
crop to be deterined for FinGAP		



7 4.5 9 18 27 36 Kilometers

Map composed by the METSS project Date map was produced: Feb232015

The administrative boundaries are indicative ONLY

